

Downtown Neighborhood Area Traffic Study

Public Information Meeting #3 June 5, 2014 6:00 pm

- Introductions
- Project Purpose
- Project Boundaries
- Data Collection
- DNA Sector Plan Transportation Goals and Issues
- Public Meeting Summaries
- Comments/Status Short Term Solutions
- Comments/Status Long Term Solutions

Agenda

City of Albuquerque
Councilor Isaac Benton and Staff
City Officials
Other Staff Members

Consultant Staff

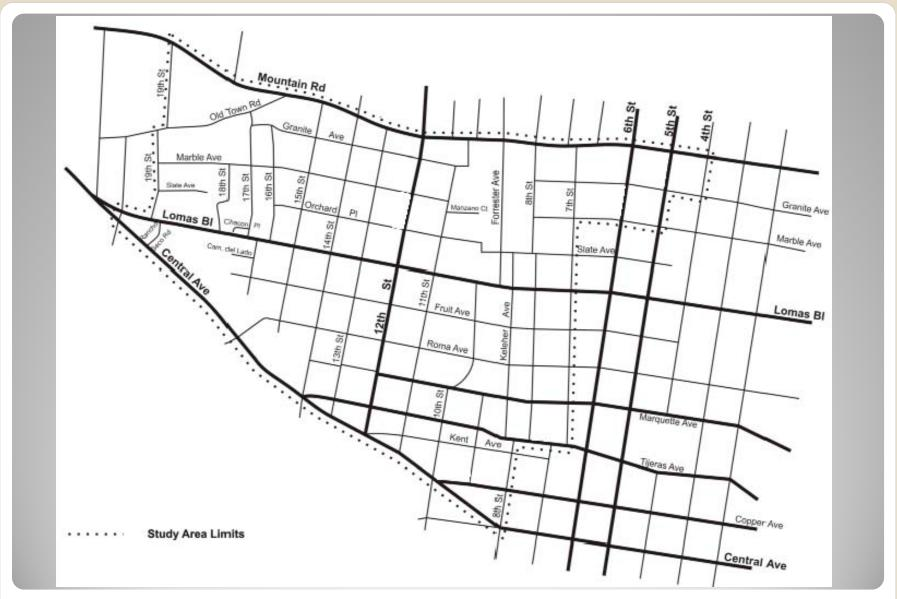
Chris Baca
Sara Lavy

Introductions

There are three main focuses of the study:

- 1. Review of Sector Plan Transportation Recommendations
- 2. Identification of potential enhancements
- 3. Public Outreach/Involvement

Project Purpose



Project Boundaries


Traffic Volume Data
 Streets
 Intersections

Speed Data

Accident Data

Data Collection

DNA Sector Plan Transportation Goals and Recommendations



PREPARED FOR: CITY OF ALBUQUERQUE PREPARED BY: CONSENSUS PLANNING, INC. IN ASSOCIATION WITH HARWICK TRANSPORTATION GROUP CHRISTOPHER WILSON

DNA Sector Development Plan

• <u>5 Transportation Goals:</u>

- 1. Walkable neighborhood
- 2. Coordinated roadway system that improves safety and function
- 3. Excellent access to transit services
- 4. Comprehensive, safe and convenient bicycle network
- Will contain alleys that are attractive and provide alternative access to garages and safe pedestrian pathways

DNA Sector Plan

- Lomas Blvd Consideration should be given to traffic "calming" techniques to ease north-south pedestrian flow across the roadway.
 - Add bump-outs to delineate on-street parking and facilitate pedestrian movements.
 - Add pedestrian/bike crossing at 14th Street and Keleher

2. Central Ave Road Diet –

• On-going study by HDR, not part of this study.

- Pedestrian Accessibility missing sidewalk sections, deteriorated or narrow sidewalks, ADA issues
 - City is currently exploring opportunities to correct the sidewalks on the north side of Lomas
 - Recommend new City Project to correct ADA issues south of Lomas
- Many sidewalk sections without parkway strips have ADA deficient driveway cut designs
 - City is currently exploring opportunities to correct the sidewalks on the north side of Lomas
 - Recommend new City Project to correct ADA issues south of Lomas

Example of Inadequate ADA



- 5. 12th Street/Mountain Road can a leftturn lane be added such as at 7th Street/Mountain?
 - Analysis of intersection shows left turn lanes on 12th Street will help signal operations.
- Maintenance of alleys some are not maintained well and attract homeless people and trash

1st Public Meeting September 15, 2012

Summary

Date: **September 15, 2012** Location: **Mid Region Council of Governments** Duration: 8:00 am to 12:00 pm Format/Attendance: **Open House – Approx. 60 people**

Meeting Summary

2nd Public Meeting December 4, 2012

Summary

Date: December 4, 2012

Location: Mid Region Council of Governments

Duration: 4:30 pm and 6:00 pm

Format: Presentation to Introduce Short Term and Long Term Alternatives

Attendance: Approx. 26 people

Meeting Summary

Comments/Status Short Term Solutions

<u>1. Speed humps on 12th Street between</u> <u>Marquette and Roma</u>

- Existing speed humps don't slow people down.
- What about 12th north of Lomas?
- Remove speed humps on 12th to reduce noise and air quality.
- Speed humps don't work.
- Could speed limit be reduced on 12th from 35 to 25 mph?

<u>STATUS</u>

- Report recommendation
- Need petition from property owners for DMD

2. Paint white line on 12th where parking is allowed

Positive comments

<u>STATUS</u> -

- Report recommendation
- Need petition from property owners for DMD.

3. Add a 4-way stop at 12th/Roma

Comments both in favor and against this recommendation

STATUS

- Report recommendation
- Additional analysis required by DMD to satisfy warrants.

<u>4. Marquette</u>
 <u>between 12</u>
 <u>and 14th –</u>
 <u>remove</u>
 <u>double yellow</u>
 <u>line, allow</u>
 <u>parking on</u>
 <u>both sides of</u>
 <u>street</u>

 No public comments




STATUS

Report recommendation

5. Add speed humps on 11th and Granite

- Positive comment
- Do something to prevent left turns at this intersection



STATUS

Revise recommendation to rumble strips instead of speed humps

6. Repair sidewalks on 14th and 15th Streets south of Lomas

 Several comments regarding sidewalks north of Lomas – City has project for that area.

STATUS

• City is currently exploring opportunities to repair the sidewalks.

7. Add "No Parking" sign on south side of Roma between 7th and 8th Streets

Positive comment.

STATUS -

- Report recommendation
- Petition needed for residential permit parking

<u>8. Add speed limit signs on 7th between Lomas</u> and Mountain

No comments

STATUS

• Signs are currently in place.

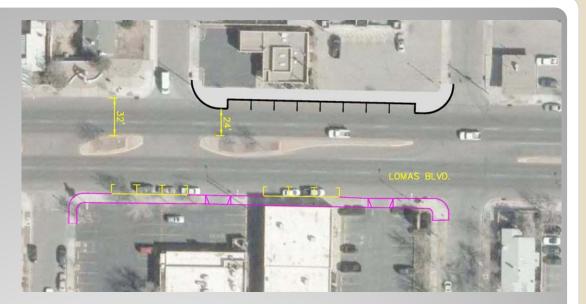
<u>9. Reclassify Marquette and Tijeras to collector</u> <u>streets instead of arterial streets</u>

Positive comments

STATUS

• This is in process and MTB has approved a reclassification of Marquette and Tijeras.

<u>10.</u> Delineate allowed parking on Lomas Blvd with white striping.



STATUS


- Report recommendation
- Positive comments
- Petition from adjacent property owners may be required.

<u>11. Add double</u> <u>yellow center</u> <u>stripe at blind</u> <u>corner of</u> <u>Laguna/Roma</u>

 Not enough speed bumps should be installed to address speeding problem

STATUS

 Modify recommendation to ensure access to alley is not prohibited.





<u>12. Sign Old Town Road adjacent to Tiguex Park as</u> <u>"One Way"</u>

- No "One Way" too many pedestrians next to park to encourage more speed
- Which way would be one-way?
- Need to coordinate with Old Town neighborhood association
- If no accidents why change?
- Good idea most traffic goes westbound

STATUS

- Report recommendation
- Petition with unanimous support will be required.



Old Town Road adjacent to Tiguex Park

Long Term Solutions

1. <u>12th Street/</u> <u>Mountain – Add</u> <u>left turn lanes</u> <u>on 12th Street</u>

- Positive comments
- Convert to 3-way signal (this was analyzed – delays worsened)

STATUS

• Report recommendation.

Granite Av

2. 12th/Lomas – Add dedicated left turn signal for southbound left during peak times.

Positive comments



STATUS

- Report recommendation
- DMD requires further study of warrant criteria and an evaluation of costs.

<u>3. Bicycle</u> <u>crossing at</u> <u>14th Street</u> <u>with flashing</u> <u>yellow</u> <u>beacons</u>

> Positive comments



STATUS

 Considering revising recommendation to change striping to Silver/University configuration (see photo)

4. Mid-block pedestrian crossing on Lomas at Keleher with crosswalk and signal

Positive comments

STATUS

• Report recommendation

 5. <u>Traffic calming on 12th</u> <u>Street, Marquette, Roma</u> <u>and Tijeras</u> – <u>bulb-outs</u>, <u>neighborhood signs</u>.

- Positive comments
- Make aesthetically pleasing

STATUS

- Report recommendation
- DMD is evaluating.



<u>6. Close off</u> <u>11th Street</u> <u>at</u> <u>Mountain</u>

 Prevent left turns instead of closing



STATUS

- Report recommendation
- Evaluating recommendation for partial closure of movements

7. Study of Lomas – Boulevard concept with trees, parking

No comments

STATUS

Report recommendation

8. Add bike detection at signalized intersections

 Button should be accessible to bicyclists without having to drive on sidewalk or get off bike.

STATUS

• Report recommendation

9. Delineate allowed parking on Lomas Blvd.

 Delineate parking in front of Lowe's



<u>STATUS</u> -

- Report recommendation
- DMD is evaluating.

Miscellaneous Comments

- What about 12th north of Lomas?
 - Classified as Minor Arterial north of Lomas cannot add speed humps
- Add permanent radar signs
 - Not proposed as they only work temporarily
- Why was Marquette/Luna and Luna/Lomas not addressed?
 - Would have to remove existing trees to realign intersection. Discussed with DNA representatives and decided trees are valuable to neighborhood.

Miscellaneous Comments

- Speed humps at other locations
 - Speed humps are only called out at specific locations in this report to address problems such as blind corners in addition to speeding.
 Other areas that residents feel may need speed humps need to go through the normal City process.

Miscellaneous Comments

- Restrict parking on 14th Street
 - Properties have minimal off-street parking available, restricting the on-street parking is not feasible.
- Add stop signs on 15th Street between Lomas and Roma
 - The feasibility will be evaluated in final report

Schedule

- July to Sept 2012
- Sept 15, 2012
- Sept to Dec 2012
- Dec 4, 2012
- Spring 2013
- February 2014
- June 5, 2014
- June 20, 2014
- July 2014

Data Collection

-

- Public Meeting #1 Held
 - Develop and Analyze Options
- Public Meeting #2 Held
- Final Draft Report with Recommendations Submitted to City
- Comments Received from City Departments on Final Draft Report
- Public Meeting #3
 - Comments from Public Meeting #3 due
 - Final Report to be Submitted to City

Project Schedule

Public comment on the recommendations presented tonight <u>PLEASE COMMENT BY</u> <u>FRIDAY, JUNE 20.</u>

 Final Report to be submitted to City with recommendations in July, 2014



Your Concerns Regarding Traffic in the Downtown Neighborhood Area

please be specific!

What we need from you

For more information or to provide your comments please contact Tom Menicucci City of Albuquerque (505) 768-3126 TMenicucci@cabq.gov

Contact information

THANK YOU